

Your Ref Number : 5219 Boral Client Service ID : 116565

King and Campbell Pty Ltd Date: 12 November 2013

PO Box 243

Port Macquarie New South Wales 2444


Attention: Terrance Stafford

Email: terrances@kingcampbell.com.au

Dear Sir or Madam:

AHIMS Web Service search for the following area at Lot: 4, DP:DP114687 with a Buffer of 0 meters, conducted by Terrance Stafford on 12 November 2013.

The context area of your search is shown in the map below. Please note that the map does not accurately display the exact boundaries of the search as defined in the paragraph above. The map is to be used for general reference purposes only.



- 0 Aboriginal sites are recorded in or near the above location.
- 0 Aboriginal places have been declared in or near the above location. *

- You must do an extensive search if AHIMS has shown that there are Aboriginal sites or places recorded in the search area.
- If you are checking AHIMS as a part of your due diligence, refer to the next steps of the Due Diligence Code of practice.
- You can get further information about Aboriginal places by looking at the gazettal notice that declared it. Aboriginal places gazetted after 2001 are available on the NSW Government Gazette (http://www.nsw.gov.au/gazette) website. Gazettal notices published prior to 2001 can be obtained from Office of Environment and Heritage's Aboriginal Heritage Information Unit upon request

Important information about your AHIMS search

- The information derived from the AHIMS search is only to be used for the purpose for which it was requested. It is not be made available to the public.
- AHIMS records information about Aboriginal sites that have been provided to Office of Environment and Heritage and Aboriginal places that have been declared by the Minister;
- Information recorded on AHIMS may vary in its accuracy and may not be up to date. Location details are
 recorded as grid references and it is important to note that there may be errors or omissions in these
 recordings,
- Some parts of New South Wales have not been investigated in detail and there may be fewer records of Aboriginal sites in those areas. These areas may contain Aboriginal sites which are not recorded on AHIMS.
- Aboriginal objects are protected under the National Parks and Wildlife Act 1974 even if they are not recorded as a site on AHIMS.
- This search can form part of your due diligence and remains valid for 12 months.



Your Ref Number : 5219 Boral Client Service ID : 116558

King and Campbell Pty Ltd Date: 12 November 2013

PO Box 243

Port Macquarie New South Wales 2444


Attention: Terrance Stafford

Email: terrances@kingcampbell.com.au

Dear Sir or Madam:

AHIMS Web Service search for the following area at Lot: 265, DP:DP754454 with a Buffer of 0 meters, conducted by Terrance Stafford on 12 November 2013.

The context area of your search is shown in the map below. Please note that the map does not accurately display the exact boundaries of the search as defined in the paragraph above. The map is to be used for general reference purposes only.



- 0 Aboriginal sites are recorded in or near the above location.
- 0 Aboriginal places have been declared in or near the above location. *

- You must do an extensive search if AHIMS has shown that there are Aboriginal sites or places recorded in the search area.
- If you are checking AHIMS as a part of your due diligence, refer to the next steps of the Due Diligence Code of practice.
- You can get further information about Aboriginal places by looking at the gazettal notice that declared it. Aboriginal places gazetted after 2001 are available on the NSW Government Gazette (http://www.nsw.gov.au/gazette) website. Gazettal notices published prior to 2001 can be obtained from Office of Environment and Heritage's Aboriginal Heritage Information Unit upon request

Important information about your AHIMS search

- The information derived from the AHIMS search is only to be used for the purpose for which it was requested. It is not be made available to the public.
- AHIMS records information about Aboriginal sites that have been provided to Office of Environment and Heritage and Aboriginal places that have been declared by the Minister;
- Information recorded on AHIMS may vary in its accuracy and may not be up to date. Location details are
 recorded as grid references and it is important to note that there may be errors or omissions in these
 recordings,
- Some parts of New South Wales have not been investigated in detail and there may be fewer records of Aboriginal sites in those areas. These areas may contain Aboriginal sites which are not recorded on AHIMS.
- Aboriginal objects are protected under the National Parks and Wildlife Act 1974 even if they are not recorded as a site on AHIMS.
- This search can form part of your due diligence and remains valid for 12 months.



Your Ref Number : 5219 Boral Client Service ID : 116559

King and Campbell Pty Ltd Date: 12 November 2013

PO Box 243

Port Macquarie New South Wales 2444


Attention: Terrance Stafford

Email: terrances@kingcampbell.com.au

Dear Sir or Madam:

AHIMS Web Service search for the following area at Lot: 266, DP:DP754454 with a Buffer of 0 meters, conducted by Terrance Stafford on 12 November 2013.

The context area of your search is shown in the map below. Please note that the map does not accurately display the exact boundaries of the search as defined in the paragraph above. The map is to be used for general reference purposes only.



- 0 Aboriginal sites are recorded in or near the above location.
- 0 Aboriginal places have been declared in or near the above location. *

- You must do an extensive search if AHIMS has shown that there are Aboriginal sites or places recorded in the search area.
- If you are checking AHIMS as a part of your due diligence, refer to the next steps of the Due Diligence Code of practice.
- You can get further information about Aboriginal places by looking at the gazettal notice that declared it. Aboriginal places gazetted after 2001 are available on the NSW Government Gazette (http://www.nsw.gov.au/gazette) website. Gazettal notices published prior to 2001 can be obtained from Office of Environment and Heritage's Aboriginal Heritage Information Unit upon request

Important information about your AHIMS search

- The information derived from the AHIMS search is only to be used for the purpose for which it was requested. It is not be made available to the public.
- AHIMS records information about Aboriginal sites that have been provided to Office of Environment and Heritage and Aboriginal places that have been declared by the Minister;
- Information recorded on AHIMS may vary in its accuracy and may not be up to date. Location details are
 recorded as grid references and it is important to note that there may be errors or omissions in these
 recordings,
- Some parts of New South Wales have not been investigated in detail and there may be fewer records of Aboriginal sites in those areas. These areas may contain Aboriginal sites which are not recorded on AHIMS.
- Aboriginal objects are protected under the National Parks and Wildlife Act 1974 even if they are not recorded as a site on AHIMS.
- This search can form part of your due diligence and remains valid for 12 months.



Your Ref Number : 5219 Boral Client Service ID : 116560

King and Campbell Pty Ltd Date: 12 November 2013

PO Box 243

Port Macquarie New South Wales 2444

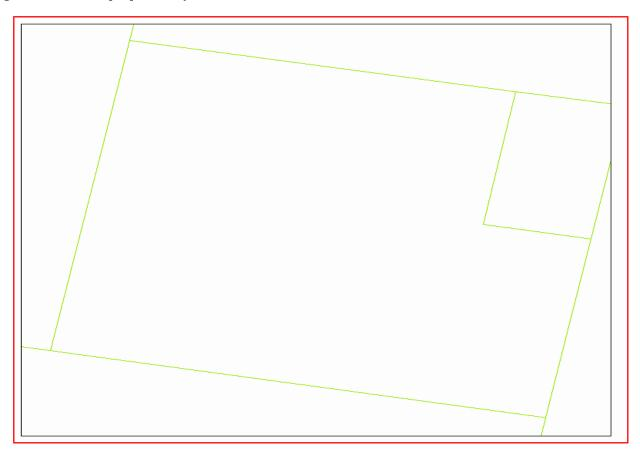
Attention: Terrance Stafford

Email: terrances@kingcampbell.com.au

Dear Sir or Madam:

AHIMS Web Service search for the following area at Lot: 267, DP:DP754454 with a Buffer of 0 meters, conducted by Terrance Stafford on 12 November 2013.

The context area of your search is shown in the map below. Please note that the map does not accurately display the exact boundaries of the search as defined in the paragraph above. The map is to be used for general reference purposes only.



- 0 Aboriginal sites are recorded in or near the above location.
- 0 Aboriginal places have been declared in or near the above location. *

- You must do an extensive search if AHIMS has shown that there are Aboriginal sites or places recorded in the search area.
- If you are checking AHIMS as a part of your due diligence, refer to the next steps of the Due Diligence Code of practice.
- You can get further information about Aboriginal places by looking at the gazettal notice that declared it. Aboriginal places gazetted after 2001 are available on the NSW Government Gazette (http://www.nsw.gov.au/gazette) website. Gazettal notices published prior to 2001 can be obtained from Office of Environment and Heritage's Aboriginal Heritage Information Unit upon request

Important information about your AHIMS search

- The information derived from the AHIMS search is only to be used for the purpose for which it was requested. It is not be made available to the public.
- AHIMS records information about Aboriginal sites that have been provided to Office of Environment and Heritage and Aboriginal places that have been declared by the Minister;
- Information recorded on AHIMS may vary in its accuracy and may not be up to date. Location details are
 recorded as grid references and it is important to note that there may be errors or omissions in these
 recordings,
- Some parts of New South Wales have not been investigated in detail and there may be fewer records of Aboriginal sites in those areas. These areas may contain Aboriginal sites which are not recorded on AHIMS.
- Aboriginal objects are protected under the National Parks and Wildlife Act 1974 even if they are not recorded as a site on AHIMS.
- This search can form part of your due diligence and remains valid for 12 months.



Your Ref Number : 5219 Boral Client Service ID : 116561

King and Campbell Pty Ltd Date: 12 November 2013

PO Box 243

Port Macquarie New South Wales 2444


Attention: Terrance Stafford

Email: terrances@kingcampbell.com.au

Dear Sir or Madam:

AHIMS Web Service search for the following area at Lot: 268, DP:DP754454 with a Buffer of 0 meters, conducted by Terrance Stafford on 12 November 2013.

The context area of your search is shown in the map below. Please note that the map does not accurately display the exact boundaries of the search as defined in the paragraph above. The map is to be used for general reference purposes only.



- 0 Aboriginal sites are recorded in or near the above location.
- 0 Aboriginal places have been declared in or near the above location. *

- You must do an extensive search if AHIMS has shown that there are Aboriginal sites or places recorded in the search area.
- If you are checking AHIMS as a part of your due diligence, refer to the next steps of the Due Diligence Code of practice.
- You can get further information about Aboriginal places by looking at the gazettal notice that declared it. Aboriginal places gazetted after 2001 are available on the NSW Government Gazette (http://www.nsw.gov.au/gazette) website. Gazettal notices published prior to 2001 can be obtained from Office of Environment and Heritage's Aboriginal Heritage Information Unit upon request

Important information about your AHIMS search

- The information derived from the AHIMS search is only to be used for the purpose for which it was requested. It is not be made available to the public.
- AHIMS records information about Aboriginal sites that have been provided to Office of Environment and Heritage and Aboriginal places that have been declared by the Minister;
- Information recorded on AHIMS may vary in its accuracy and may not be up to date. Location details are
 recorded as grid references and it is important to note that there may be errors or omissions in these
 recordings,
- Some parts of New South Wales have not been investigated in detail and there may be fewer records of Aboriginal sites in those areas. These areas may contain Aboriginal sites which are not recorded on AHIMS.
- Aboriginal objects are protected under the National Parks and Wildlife Act 1974 even if they are not recorded as a site on AHIMS.
- This search can form part of your due diligence and remains valid for 12 months.



Your Ref Number : 5219 Boral Client Service ID : 116562

King and Campbell Pty Ltd Date: 12 November 2013

PO Box 243

Port Macquarie New South Wales 2444


Attention: Terrance Stafford

Email: terrances@kingcampbell.com.au

Dear Sir or Madam:

AHIMS Web Service search for the following area at Lot: 269, DP:DP754454 with a Buffer of 0 meters, conducted by Terrance Stafford on 12 November 2013.

The context area of your search is shown in the map below. Please note that the map does not accurately display the exact boundaries of the search as defined in the paragraph above. The map is to be used for general reference purposes only.



- 0 Aboriginal sites are recorded in or near the above location.
- 0 Aboriginal places have been declared in or near the above location. *

- You must do an extensive search if AHIMS has shown that there are Aboriginal sites or places recorded in the search area.
- If you are checking AHIMS as a part of your due diligence, refer to the next steps of the Due Diligence Code of practice.
- You can get further information about Aboriginal places by looking at the gazettal notice that declared it. Aboriginal places gazetted after 2001 are available on the NSW Government Gazette (http://www.nsw.gov.au/gazette) website. Gazettal notices published prior to 2001 can be obtained from Office of Environment and Heritage's Aboriginal Heritage Information Unit upon request

Important information about your AHIMS search

- The information derived from the AHIMS search is only to be used for the purpose for which it was requested. It is not be made available to the public.
- AHIMS records information about Aboriginal sites that have been provided to Office of Environment and Heritage and Aboriginal places that have been declared by the Minister;
- Information recorded on AHIMS may vary in its accuracy and may not be up to date. Location details are
 recorded as grid references and it is important to note that there may be errors or omissions in these
 recordings,
- Some parts of New South Wales have not been investigated in detail and there may be fewer records of Aboriginal sites in those areas. These areas may contain Aboriginal sites which are not recorded on AHIMS.
- Aboriginal objects are protected under the National Parks and Wildlife Act 1974 even if they are not recorded as a site on AHIMS.
- This search can form part of your due diligence and remains valid for 12 months.



Your Ref Number : 5219 Boral Client Service ID : 116563

King and Campbell Pty Ltd Date: 12 November 2013

PO Box 243

Port Macquarie New South Wales 2444

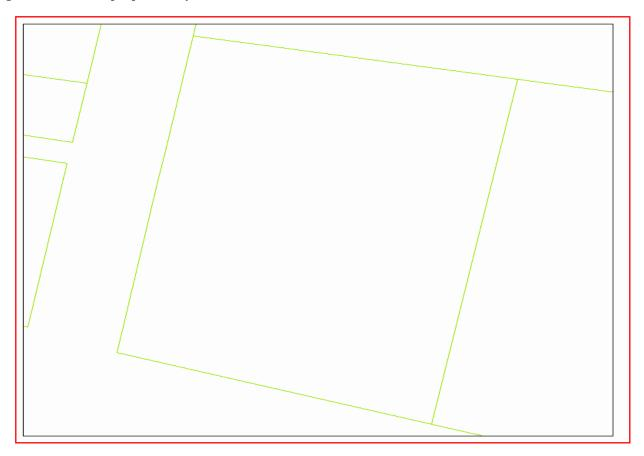
Attention: Terrance Stafford

Email: terrances@kingcampbell.com.au

Dear Sir or Madam:

AHIMS Web Service search for the following area at Lot: 270, DP:DP754454 with a Buffer of 0 meters, conducted by Terrance Stafford on 12 November 2013.

The context area of your search is shown in the map below. Please note that the map does not accurately display the exact boundaries of the search as defined in the paragraph above. The map is to be used for general reference purposes only.



- 0 Aboriginal sites are recorded in or near the above location.
- 0 Aboriginal places have been declared in or near the above location. *

- You must do an extensive search if AHIMS has shown that there are Aboriginal sites or places recorded in the search area.
- If you are checking AHIMS as a part of your due diligence, refer to the next steps of the Due Diligence Code of practice.
- You can get further information about Aboriginal places by looking at the gazettal notice that declared it. Aboriginal places gazetted after 2001 are available on the NSW Government Gazette (http://www.nsw.gov.au/gazette) website. Gazettal notices published prior to 2001 can be obtained from Office of Environment and Heritage's Aboriginal Heritage Information Unit upon request

Important information about your AHIMS search

- The information derived from the AHIMS search is only to be used for the purpose for which it was requested. It is not be made available to the public.
- AHIMS records information about Aboriginal sites that have been provided to Office of Environment and Heritage and Aboriginal places that have been declared by the Minister;
- Information recorded on AHIMS may vary in its accuracy and may not be up to date. Location details are
 recorded as grid references and it is important to note that there may be errors or omissions in these
 recordings,
- Some parts of New South Wales have not been investigated in detail and there may be fewer records of Aboriginal sites in those areas. These areas may contain Aboriginal sites which are not recorded on AHIMS.
- Aboriginal objects are protected under the National Parks and Wildlife Act 1974 even if they are not recorded as a site on AHIMS.
- This search can form part of your due diligence and remains valid for 12 months.



Your Ref Number : 5219 Boral Client Service ID : 116564

King and Campbell Pty Ltd Date: 12 November 2013

PO Box 243

Port Macquarie New South Wales 2444

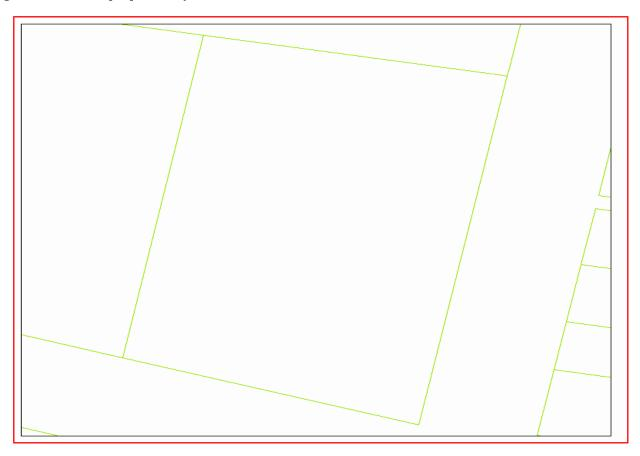
Attention: Terrance Stafford

Email: terrances@kingcampbell.com.au

Dear Sir or Madam:

AHIMS Web Service search for the following area at Lot: 310, DP:DP754454 with a Buffer of 0 meters, conducted by Terrance Stafford on 12 November 2013.

The context area of your search is shown in the map below. Please note that the map does not accurately display the exact boundaries of the search as defined in the paragraph above. The map is to be used for general reference purposes only.



- 0 Aboriginal sites are recorded in or near the above location.
- 0 Aboriginal places have been declared in or near the above location. *

- You must do an extensive search if AHIMS has shown that there are Aboriginal sites or places recorded in the search area.
- If you are checking AHIMS as a part of your due diligence, refer to the next steps of the Due Diligence Code of practice.
- You can get further information about Aboriginal places by looking at the gazettal notice that declared it. Aboriginal places gazetted after 2001 are available on the NSW Government Gazette (http://www.nsw.gov.au/gazette) website. Gazettal notices published prior to 2001 can be obtained from Office of Environment and Heritage's Aboriginal Heritage Information Unit upon request

Important information about your AHIMS search

- The information derived from the AHIMS search is only to be used for the purpose for which it was requested. It is not be made available to the public.
- AHIMS records information about Aboriginal sites that have been provided to Office of Environment and Heritage and Aboriginal places that have been declared by the Minister;
- Information recorded on AHIMS may vary in its accuracy and may not be up to date. Location details are
 recorded as grid references and it is important to note that there may be errors or omissions in these
 recordings,
- Some parts of New South Wales have not been investigated in detail and there may be fewer records of Aboriginal sites in those areas. These areas may contain Aboriginal sites which are not recorded on AHIMS.
- Aboriginal objects are protected under the National Parks and Wildlife Act 1974 even if they are not recorded as a site on AHIMS.
- This search can form part of your due diligence and remains valid for 12 months.



Your Ref Number : 5219 Boral

Client Service ID: 116577

Date: 12 November 2013

King and Campbell Pty Ltd

PO Box 243

Port Macquarie New South Wales 2444

Attention: Terrance Stafford

Email: terrances@kingcampbell.com.au

Dear Sir or Madam:

AHIMS Web Service search for the following area at Lot: 7301, DP:DP1142407 with a Buffer of 200 meters. Additional Info: Planning proposal, conducted by Terrance Stafford on 12 November 2013.

The context area of your search is shown in the map below. Please note that the map does not accurately display the exact boundaries of the search as defined in the paragraph above. The map is to be used for general reference purposes only.



- 1 Aboriginal sites are recorded in or near the above location.
- 0 Aboriginal places have been declared in or near the above location. *

- You must do an extensive search if AHIMS has shown that there are Aboriginal sites or places recorded in the search area.
- If you are checking AHIMS as a part of your due diligence, refer to the next steps of the Due Diligence Code of practice.
- You can get further information about Aboriginal places by looking at the gazettal notice that declared it. Aboriginal places gazetted after 2001 are available on the NSW Government Gazette (http://www.nsw.gov.au/gazette) website. Gazettal notices published prior to 2001 can be obtained from Office of Environment and Heritage's Aboriginal Heritage Information Unit upon request

Important information about your AHIMS search

- The information derived from the AHIMS search is only to be used for the purpose for which it was requested. It is not be made available to the public.
- AHIMS records information about Aboriginal sites that have been provided to Office of Environment and Heritage and Aboriginal places that have been declared by the Minister;
- Information recorded on AHIMS may vary in its accuracy and may not be up to date. Location details are
 recorded as grid references and it is important to note that there may be errors or omissions in these
 recordings,
- Some parts of New South Wales have not been investigated in detail and there may be fewer records of Aboriginal sites in those areas. These areas may contain Aboriginal sites which are not recorded on AHIMS.
- Aboriginal objects are protected under the National Parks and Wildlife Act 1974 even if they are not recorded as a site on AHIMS.
- This search can form part of your due diligence and remains valid for 12 months.



Your Ref Number : 5219 Boral Client Service ID : 116574

King and Campbell Pty Ltd Date: 12 November 2013

PO Box 243

Port Macquarie New South Wales 2444

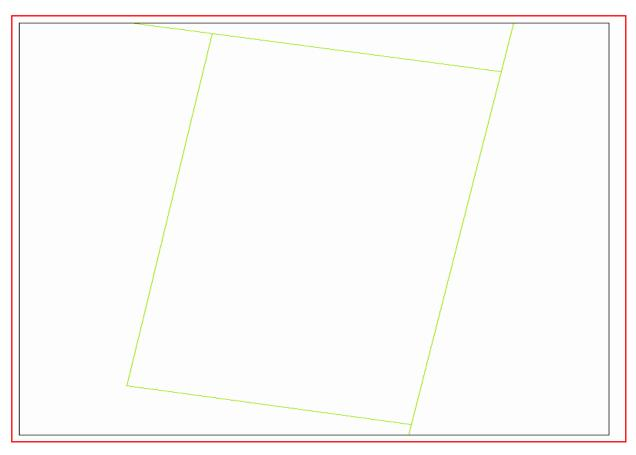
Attention: Terrance Stafford

Email: terrances@kingcampbell.com.au

Dear Sir or Madam:

AHIMS Web Service search for the following area at Lot: 7301, DP:DP1142407 with a Buffer of 0 meters, conducted by Terrance Stafford on 12 November 2013.

The context area of your search is shown in the map below. Please note that the map does not accurately display the exact boundaries of the search as defined in the paragraph above. The map is to be used for general reference purposes only.



A search of the Office of the Environment and Heritage AHIMS Web Services (Aboriginal Heritage Information Management System) has shown that:

0 Aboriginal places have been declared in or near the above location. *

- You must do an extensive search if AHIMS has shown that there are Aboriginal sites or places recorded in the search area.
- If you are checking AHIMS as a part of your due diligence, refer to the next steps of the Due Diligence Code of practice.
- You can get further information about Aboriginal places by looking at the gazettal notice that declared it. Aboriginal places gazetted after 2001 are available on the NSW Government Gazette (http://www.nsw.gov.au/gazette) website. Gazettal notices published prior to 2001 can be obtained from Office of Environment and Heritage's Aboriginal Heritage Information Unit upon request

Important information about your AHIMS search

- The information derived from the AHIMS search is only to be used for the purpose for which it was requested. It is not be made available to the public.
- AHIMS records information about Aboriginal sites that have been provided to Office of Environment and Heritage and Aboriginal places that have been declared by the Minister;
- Information recorded on AHIMS may vary in its accuracy and may not be up to date. Location details are
 recorded as grid references and it is important to note that there may be errors or omissions in these
 recordings,
- Some parts of New South Wales have not been investigated in detail and there may be fewer records of Aboriginal sites in those areas. These areas may contain Aboriginal sites which are not recorded on AHIMS.
- Aboriginal objects are protected under the National Parks and Wildlife Act 1974 even if they are not recorded as a site on AHIMS.
- This search can form part of your due diligence and remains valid for 12 months.



AHIMS Web Services (AWS)

Extensive search - Site list report

Your Ref Number: 5219 Boral Client Service ID: 116577

Reports 2103 SiteTypes Burial/s Permits SiteFeatures Burial:-Site Status Valid Open site Context Northing 6473975 Mr.K Heffernan,Jan Klaver Easting 439700 26 Zone Recorders Datum AGD Wingham Burial Ground; SiteName Contact 30-5-0031 SiteID

Report generated by AHIMS Web Service on 12/11/2013 for Terrance Stafford for the following area at Lot: 7301, DP:DP1142407 with a Buffer of 200 meters. Additional Info: Planning

proposal. Number of Aboriginal sites and Aboriginal objects found is 1

This information is not guaranteed to be free from error omission. Office of Environment and Heritage (NSW) and its employees disclaim liability for any act done or omission made on the information and consequences of such acts or omission.